Clairemont

ngaged

Clairemont Mesa Community Plan Update: Mobility

Planning Department June 11, 2019 Alcott Elementary School



1. Introduction

- 2. Mobility Planning
- 3. Initial Public Outreach
- 4. Existing Conditions Report
- 5. Existing Mobility Goals
- 6. Potential Opportunities

7. Next Steps

Outline

Mobility Planning


www.ClairemontPlan.org

sandiego.gov

Mobility Planning

"Improve mobility through development of a balanced, multimodal transportation network"

Mobility Element



Initial Public Outreach

www.ClairemontPlan.org

sandiego.gov

Initial Outreach





www.ClairemontPlan.org

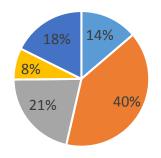
SD Clairemont Community Plan Update Initial Outreach

How do you currently commute to work/school, within the community?

16% 11%	
5%	68%

■ Vehicle ■ Transit ■ Bike ■ Ped

Which other mode of travel are you willing to try?



Mobility Commuting Questionnaire

- How do you currently commute within the community?
- Which other mode of travel are you willing to try?
- What would encourage you to use another mode of travel?

<u>Results</u>

- 68% currently commute using a vehicle (Some indicated carpool)
 - 40% are willing to try transit (trolley or bus)

Top ranked improvements to encourage travel by another mode of transportation:

- On-demand shuttle service
- Improved bike facilities
- Access to trolley station
- Shuttle service









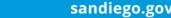


Initial Outreach

Mobility – Issues and Opportunities Map

Issues and Improvements mentioned include:

- Ped/Bike connections to Mission Bay
- Concern of single SB lane along Morena Boulevard
- Addition of bicycle facility connections to Pacific Beach, Rose Creek Trail, Rose Canyon Bike Path, Clairemont Drive
- Gaps in bike network along Balboa Avenue and Clairemont Mesa
- Missing sidewalks southern portion of community
- Transit improvements (bus pull out) & opportunity for transit center (Clairemont Town Center & Genesee Plaza)



Initial Outreach



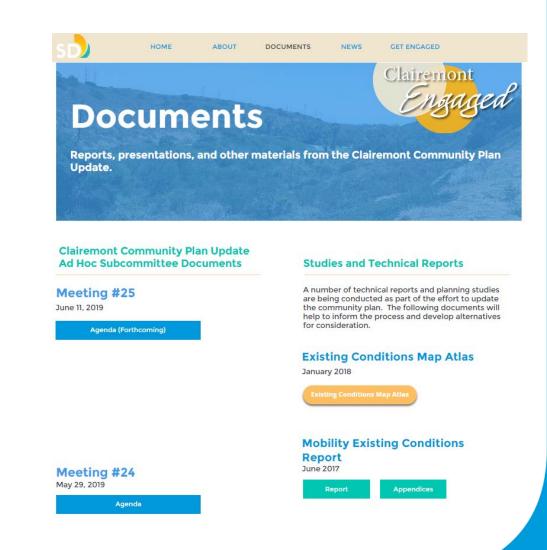


Existing Conditions Report

Existing Conditions

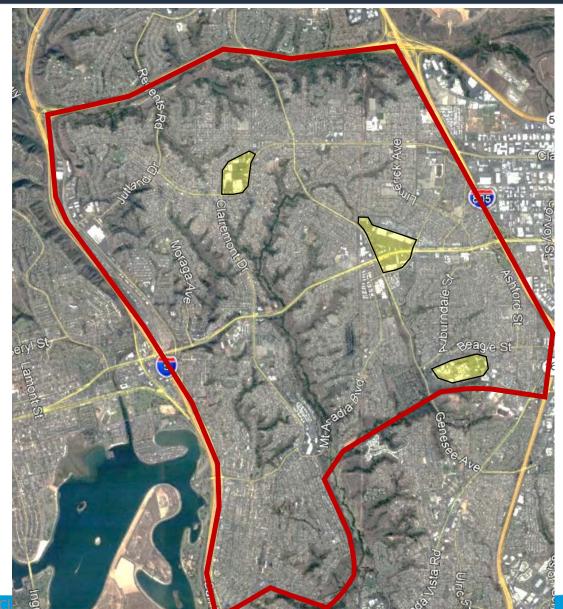
Existing Conditions Report

- Analyzed vehicle, bicycle, pedestrian and transit modes
- Completed in June 2017
- Download at <u>https://www.clairemontplan.org/</u> <u>documents</u>



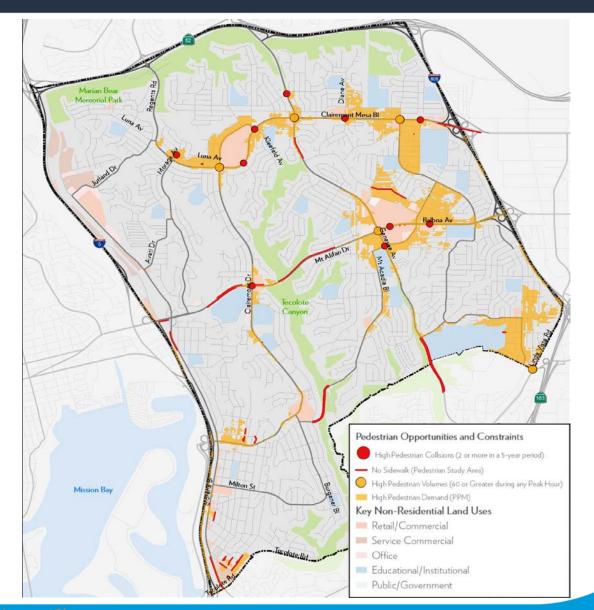
Facts

- Auto-centric
- Primarily residences
- Regional land uses:
 - Clairemont Town
 Square
 - Genesee Plaza
 - San Diego Mesa College
- Congestion near freeways
- Limited bicycle facilities
- Limited transit facilities



s Clairemont Community Plan Update Pedestrian Issues & Needs

- High pedestrian volume on Clairemont Mesa Blvd
- Pedestrian collisions
 - Clairemont Mesa Blvd
 - Balboa Ave
 - Genesee Ave



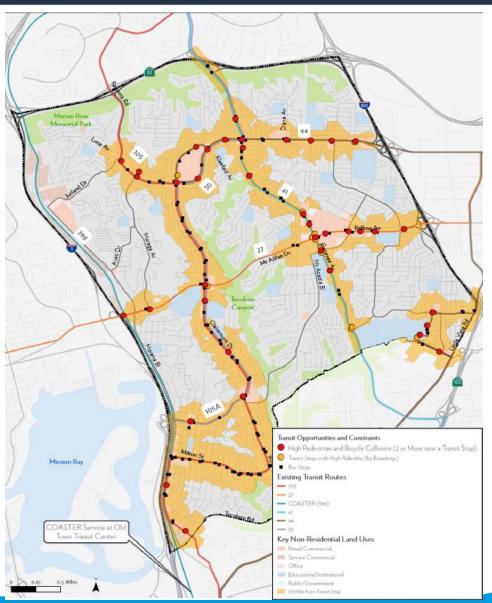
SD) Clairemont Community Plan Update Bicycle Issues & Needs

- High bicycle volume Clairemont Dr/Clairemont Mesa Blvd
- High stress facilities on all major roadways
 - Regents Rd
 - Clairemont Dr
 - Clairemont Mesa Blvd
 - Genesee Ave
 - Morena Blvd
 - Balboa Ave



s Clairemont Community Plan Update Transit Issues & Needs

- Large areas within ¼ mile of a transit stop
- Lack of high-quality transit services (light rail, BRT)
- Bus routes strongly affected by roadway congestion

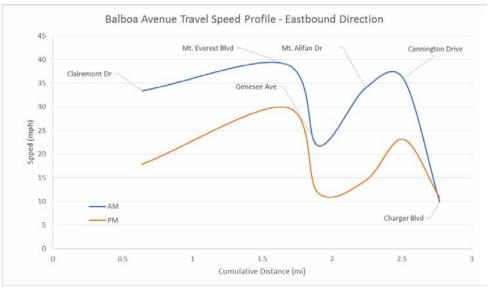


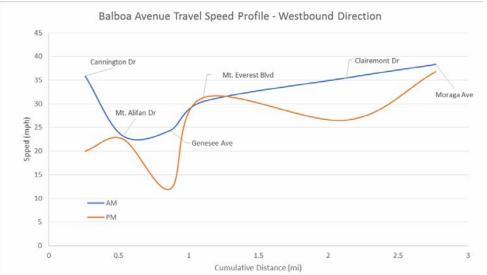
s Clairemont Community Plan Update Vehicle Issues & Needs

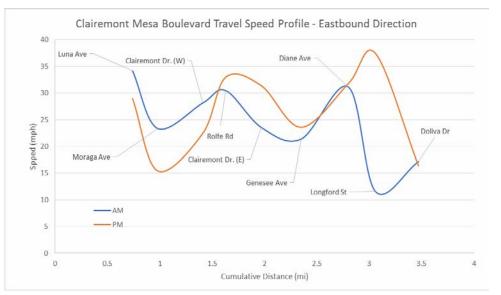
- Accessible by freeways: I-5, SR-163, I-805, and SR-52
- Balboa Ave experiences the worst intersection congestion
 - Has the highest intersection vehicle collisions
- Genesee Ave has congestion near SR-52
- Clairemont Mesa Blvd experiences congestion near retail and freeways



s Clairemont Community Plan Update Vehicle Issues & Needs









www.ClairemontPlan.org


Existing Mobility Goals

www.ClairemontPlan.org

sandiego.gov

Existing Transportation Goals

- To improve mobility through development of a balanced, multi-modal transportation network.
- A complete, functional, and interconnected pedestrian network, that is accessible to pedestrians of all abilities.
- A street and freeway system that balances the needs of multiple users of the public right-of-way.
- An interconnected street system that provides multiple linkages within and between communities.
- A safe transportation system
- Reduced single-occupant vehicle traffic on congested streets and freeways.
- Improved performance and efficiency of the street and freeway system, by means other than roadway widening or construction.
- Expanded travel options and improved personal mobility.



Mobility Goals

Clairemont Mesa

Community Plan

Mobility Goals

Existing Transportation Goals

- Improve the street system as necessary to accommodate the community's growth...
- Develop a bicycle system that will join parks and recreational areas, schools, and commercial activity centers in the community and City.
- Provide an efficient and high level of public transit within and surrounding the community.
- Enhance pedestrian circulation, particularly between higher density residential and commercial areas and to active and passive recreational facilities

Potential Opportunities

s Clairemont Community Plan Update Planning Documents

- Balboa Station Specific Plan
- Morena Corridor Specific Plan





Balboa Avenue Station Area Specific Plan

DRAFT

City of San Diego





sandiego.gov

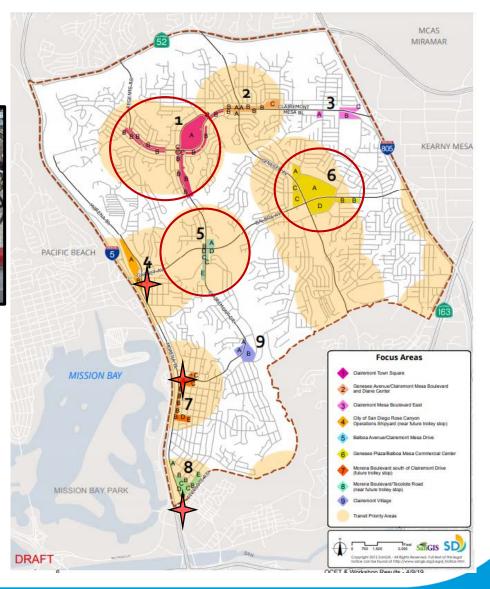
Mobility Hubs

- Focus Areas 1, 5, and 6
- New trolley stops
- Emerging Technologies



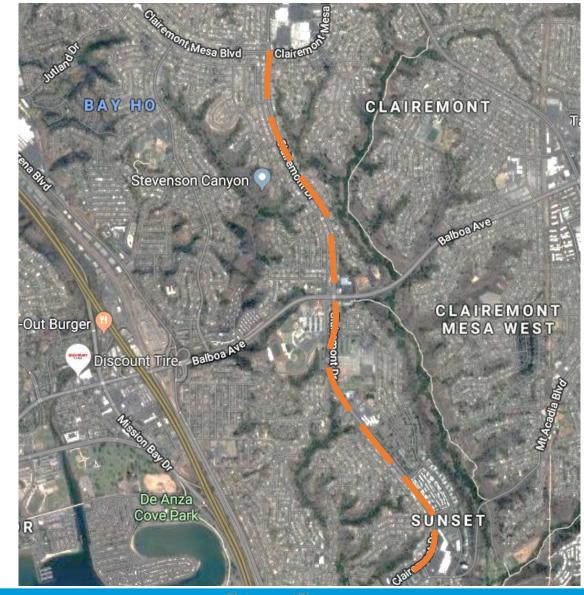






Bus Corridor

• Clairemont Dr



www.ClairemontPlan.org


sandiego.gov

Bus Corridor

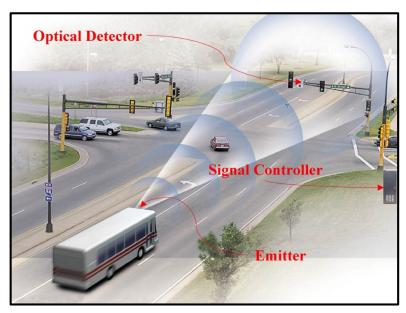
- Clairemont Dr
 - Transit priority treatments
 - Improving transit stop amenities



Quality Transit Amenities



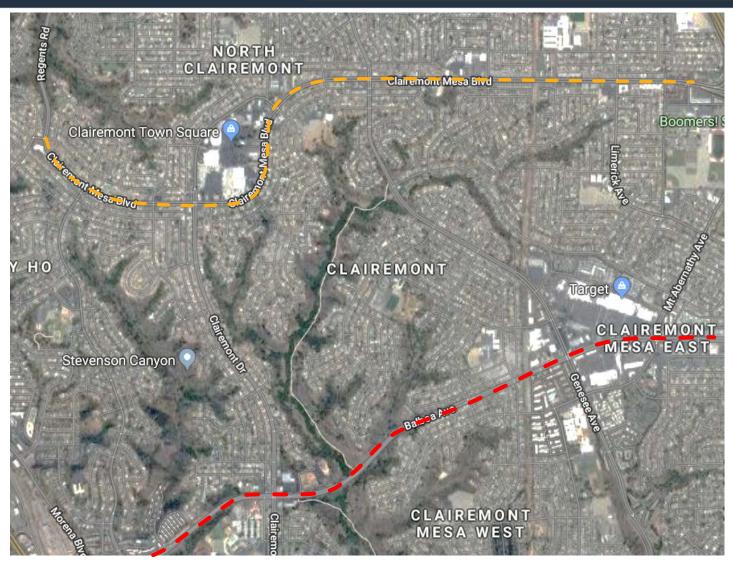
Bus Only Lane



Transit Priority Signals

Adaptive Signals

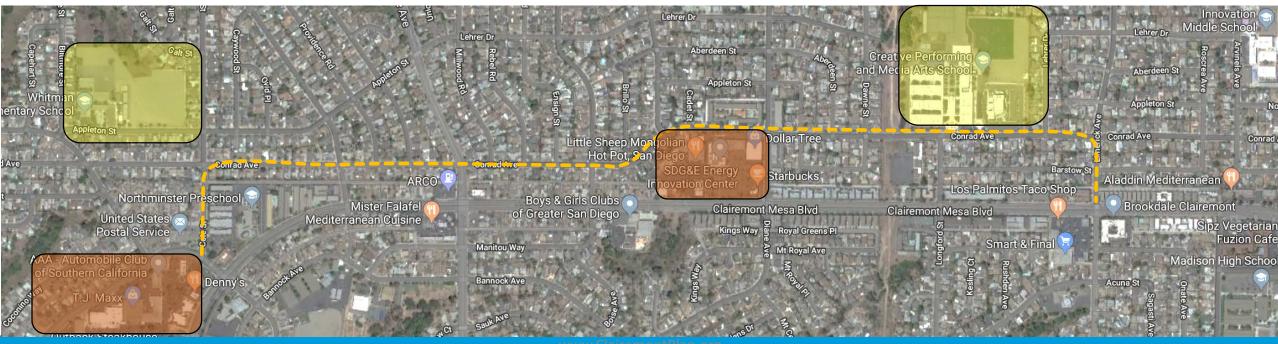
- Clairemont Mesa Blvd
 & Balboa Ave
 - Adjusts red, yellow, and green lights to accommodate realtime demand
 - 10% travel time reduction



Multi-use Path

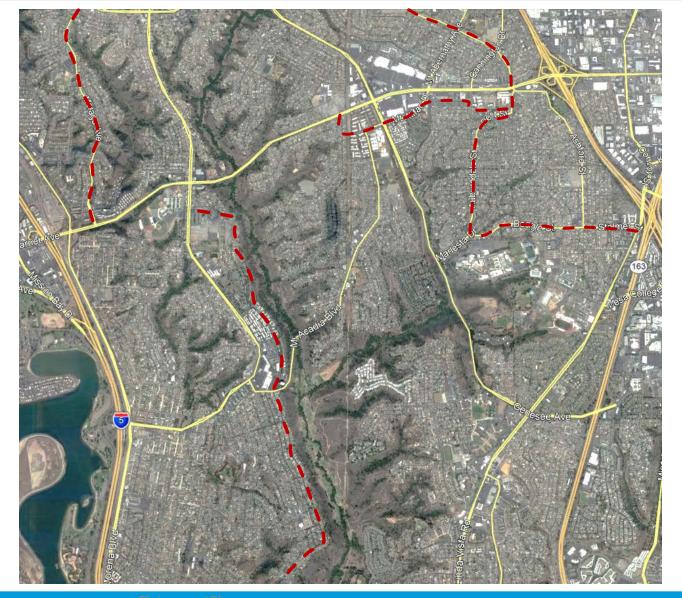
- Conrad Ave
 - Multi-use path on north side of road
 - Immediately adjacent to schools and retail





Bike Routes

 On parallel streets to major roadways



Bike Routes

- Parallel Streets to major roadways
 - Bike routes on low volume roadways
 - Traffic calming treatments
 - Reduce speeds and cut-through traffic





Speed Humps



Routing Restriction

- Incorporate land use into Transportation Forecast Model
- Refine mobility network
- Analyze 2050 Traffic Conditions



Next Steps

Clairemont

ngaged

For more information please visit:

https://www.clairemontplan.org/

